Taking it to the (Complete) Street: Denning Drive, Winter Park, FL

Florida Redevelopment Association October 24, 2018 Blake Drury Director Planning and Urban Design Community Solutions Group B.Drury@gaiconsultants.com

Kyle Dudgeon Assistant Director Planning/CRA City of Winter Park Kdudgeon@cityofwinterpark.org

Completing the Street | Complete Streets Defined

Charlotte, North Carolina

City of Winter Park "Complete Streets Policy" Resolution 2083-11:

"... Now, therefore, be it resolved that Winter Park, Florida, intends for complete street design and multimodal connectivity to be encouraged, with the aim of creating a comprehensive, integrated, and connected network for all modes of transportation.

Resolved, that the City of Winter Park affirms that all road projects should be designed to comfortably accommodate all users to the fullest extent possible . . ."

Comprehensive Plan Transportation Element (2017): Policy 2-1.1.1: Multimodal Activities

"The City defines mobility as the provision of multiple opportunities or choices in transportation modes for travel within and to/from the City through a multi-modal transportation system. The general hierarchy of modes is **1** walking, **2** bicycling, **3** transit (bus and rail), and **4**) private vehicles. The primary focus or overall mobility strategy is on the minimum provision of facilities for all modes and the connectivity based upon the mode hierarchy. Where adequate facilities exist for all modes, the City will prioritize enhancing the quality and integration of the facilities based upon the mode hierarchy."

Completing the Street | *May 12 Workshop and Walking Audit*







Understanding the Street | Users of the Street: Motorists



Motorists: Low volume/high capacity | Relatively consistent flow

<u>Safety</u>

Left turns from travel lanes At intersections, negative offset left turns Sideswipes from lane changes Bike/ped interactions

Operational

Effectively one lane in each direction - relatively consistent flow in outside lanes Potential side street delays for lack of gaps Left turn delays

Other Inconsistent aesthetics

Understanding the Street | Users of the Street: Cyclists



Experienced Cyclists: Comfortable (and may prefer) taking a lane

Safety

Speed differential w/ vehicles Left turns from travel lanes – crossing path At intersections, negative offset left turns limits visibility to oncoming traffic Sideswines from lane changes

Sideswipes from lane changes Interactions with turning traffic

<u>Operational</u> Direct connections in travel lanes Left turn delays

Other Inconsistent aesthetics Novice Cyclists: Uncomfortable riding in traffic

Safety

Perception of safety off street Speed differential w/ vehicles adjacent to sidewalk Lack of adequate off-street facility width Interactions with pedestrians Interactions with turning traffic at intersections

Operational Left turn movements Intersections

Other Inconsistent aesthetics

Understanding the Street | Users of the Street: Pedestrians

Pedestrians: Edge of Road | Disconnected Network

<u>Safety</u>

Speed differential w/ vehicles adjacent to sidewalk Disconnected sidewalk system Interactions with turning traffic at intersections

Operational

Lots of destinations (parks, retail, services, education) Long blocks between crossing opportunities Curb ramps at intersections

Other

Inconsistent aesthetics Inconsistent shade



Understanding the Street | *Users of the Street: Buses*



Buses: Low volume/high capacity | Relatively consistent flow

<u>Safety</u> Sideswipes from lane changes Bike/ped interactions

Operational

Effectively one lane in each direction - relatively consistent flow in outside lanes Denning/Webster intersection operations Some corner geometry challenges

Other

Inconsistent aesthetics

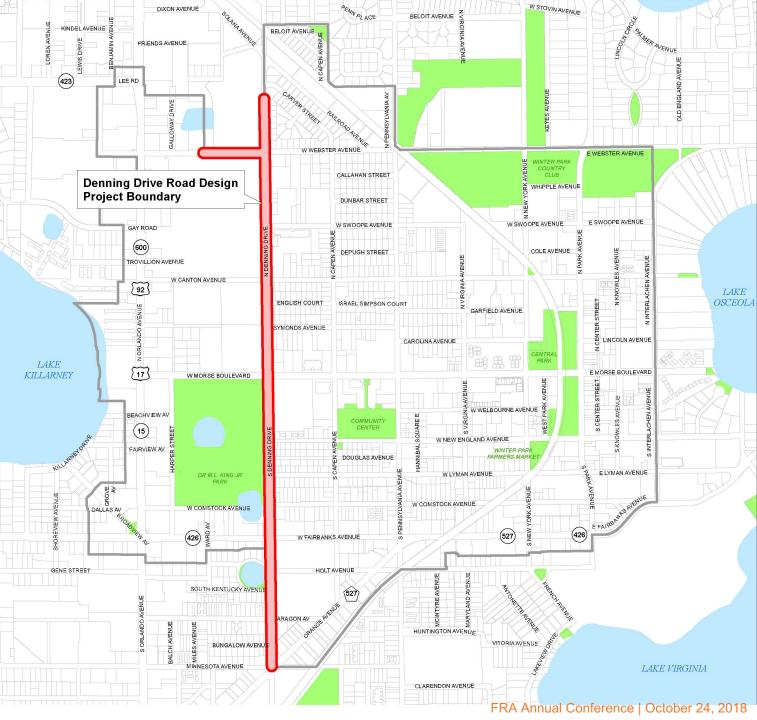
NOTE: TRANSIT RIDERS ARE PEDESTRIANS AT BEGINNING AND END OF THEIR TRIP!!!

YNX°

407-841-LYNX

Denning Drive

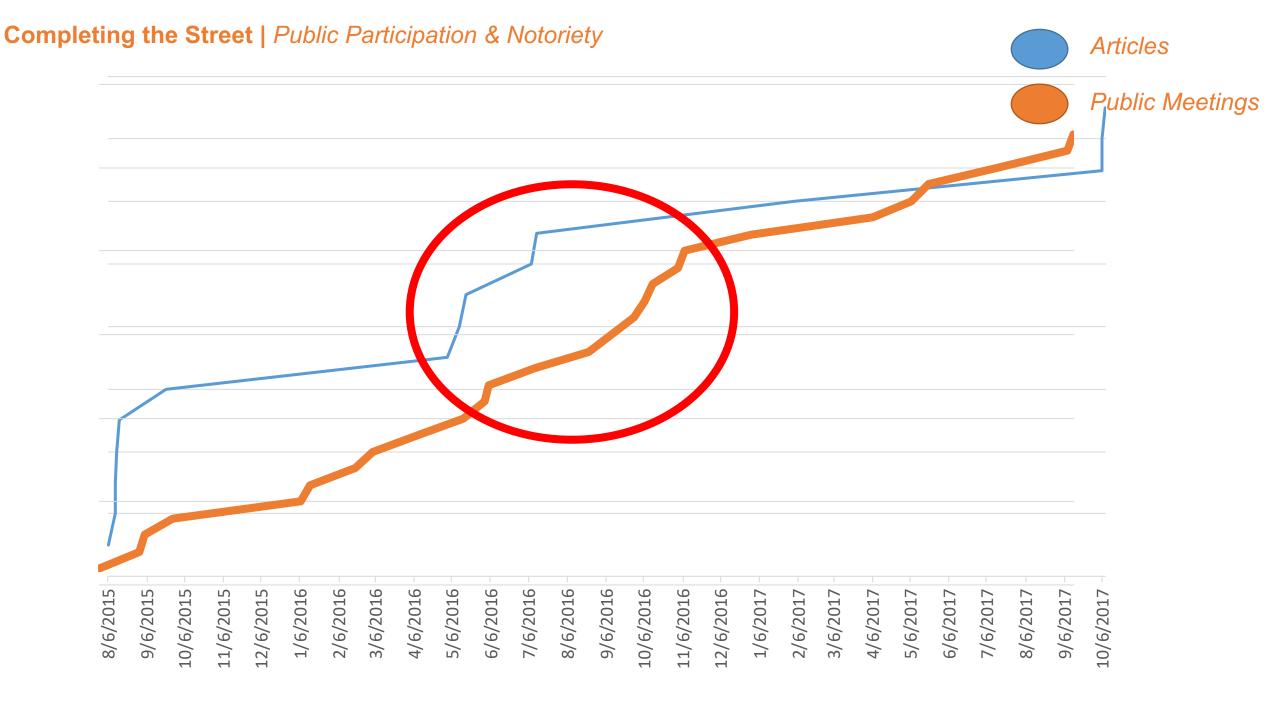


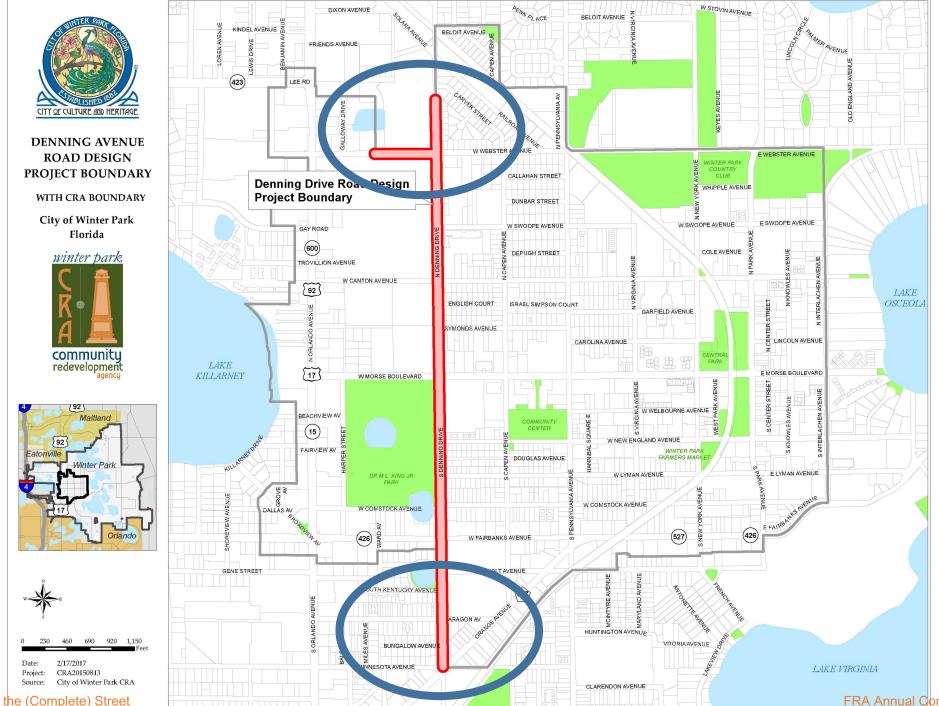


Understanding the Street | Users of the Street: Static Users









Denning Drive | Taking it to the (Complete) Street

FRA Annual Conference | October 24, 2018

Completing the Street | *Evaluating the Concept*

